

OBSERVATION ERROR - causes and solutions

F. Bouttier, Météo-France, Aug 2003

- proper observation error screening often makes the difference between data assimilation success or failure
- requires substantial effort for remote-sensed data to be useful (about 1 year)
- need to prepare 'clean' observation databases with quality metadata
- need for real-time screening in operational applications
- the amplitude and complexity of obs error can restrict or prevent the use of new 'advanced' instruments

- obs error are as much a modelling as an instrumental issue.

OBSERVATION ERRORS - synopsis

Introduction : semantics, to use or not to use an obs

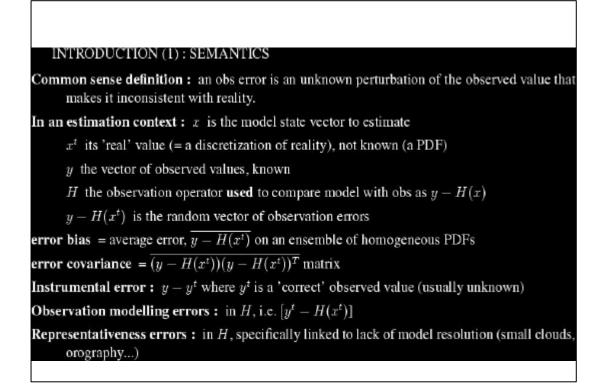
Sources of errors : conventional, remote sensing

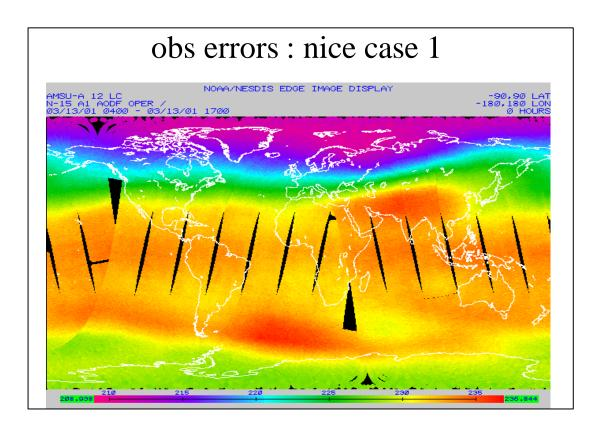
Data Monitoring : basic checks, consistency, buddy check

Real-time quality control : sanity checks, background check, thinning, variational QC Estimation of obs error statistics : error budget, variational method, colocation

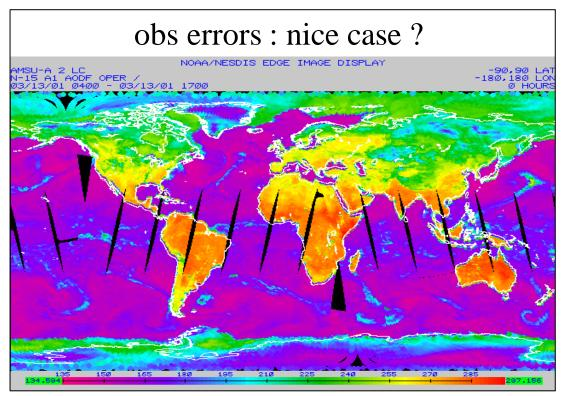
Conclusion

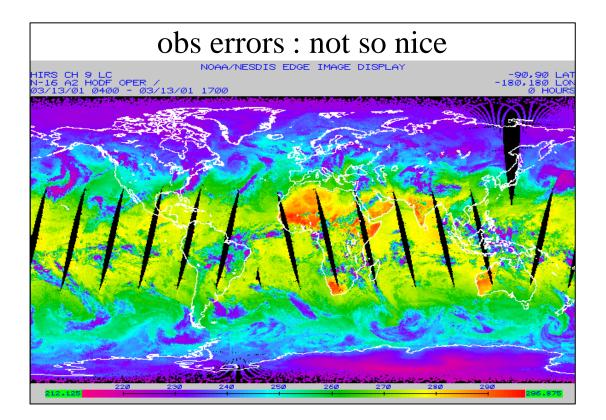














INTRODUCTION (2) : TO USE OR NOT TO USE AN OBS

The basic dilemma of observation quality control :

- obs can be biased towards 'average' states : instrument response, model-dependent preprocessing, averaging processes in instrument...
- obs can also contain random errors : thermal/sampling noise, instrument drift, interference...
- we tend to mistrust 'unexpected' observations but perhaps nature is trying to tell us something important?

typical example : intense storm development, ozone hole, etc.

do you prefer large errors into the data assimilation, or a robust and uninteresting system ? rms scores and operational constraints favour a careful (cowardly ?) approach

improving POD (probability of detection) is at the expense of FAR (false alarm rate). It is considered ok to reject a few % of observations of each type.

SOURCES OF ERRORS : CONVENTIONAL

Conceptually simple, but not perfect : ground stations, radiosondes, aircraft, dropsondes, buoys, ships, rockets...

- conventional data = in situ sensors reporting at discrete points
- instrumental errors are normally uncorrelated in space and time
- exception 1 : radiative heating of sensors (radiosondes)
- exception 2 : inertia or corruption of humidity and temperature sensors
- exception 3 : degradation of non-maintained automatic stations e.g. buoys
- built-in random noise due to sensor technology (sensitivity, sampling volume, time filter, electronics...)
- frequent human errors in observing/reporting practice ('bad' stations)
- location errors (even for fixed stations !)
- representativeness errors are mainly due to lack of model resolution and local influences (valleys, coasts, ground heterogeneity, orography)

Typical standard errors : wind=0.5m/s, T=0.5K, humidity=10

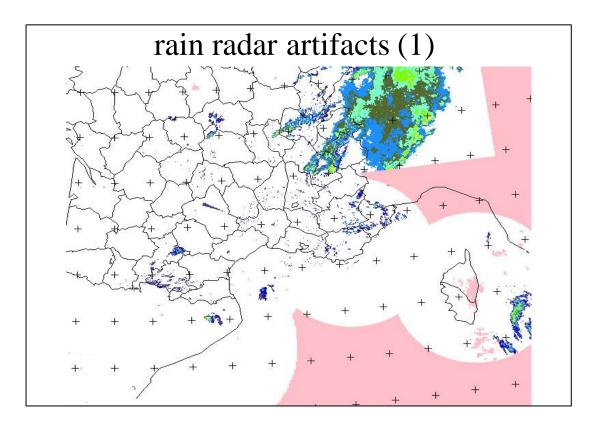


SOURCES OF ERROR : REMOTE SENSING

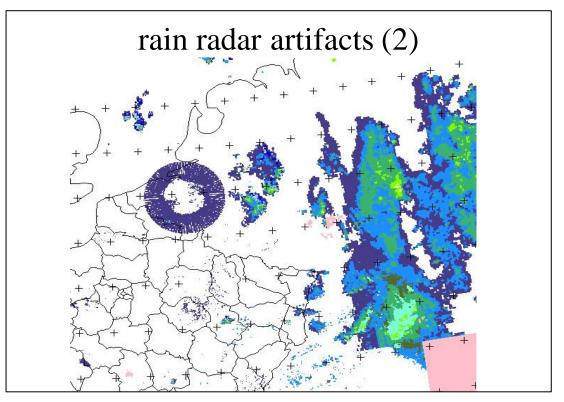
radars, radiometres, lidars, GPS, sodars...

- technological limits : instrument noise, electronics, antenna function... e.g. Ne ΔT
- drift in instrument characteristics : contamination, interference...
- location errors due to satellite navigation and radar propagation
- representativeness error linked to beam width and sensitivity functions (satellite sounders have poor along-the-beam resolution)
- complex and potentially large errors from observation modelling problems :
 - radiative transfer modelling (its physics and modelling)
 - appropriateness of underlying model (model top, not modelled fields...)
 - unknown forcings (surface, ashes, aerosols, insects, aircraft, cloud properties...)

Requires assistance from specialist communities (e.g. RTTOV) and substantial investigation work in relation with the model.



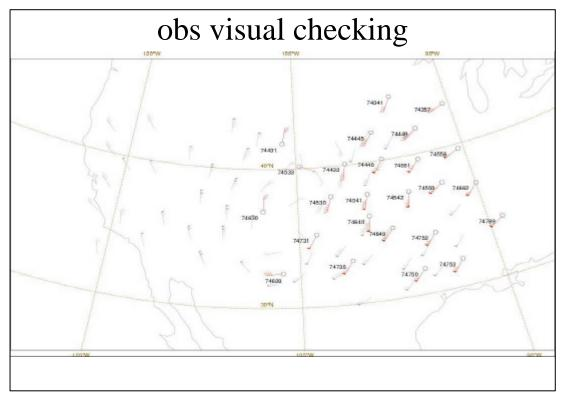


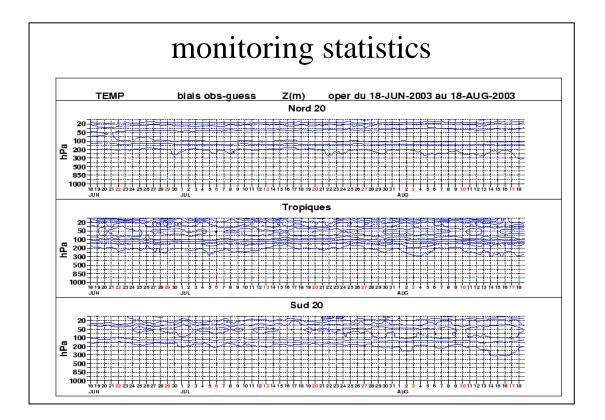


MONITORING : BASIC CHECKS

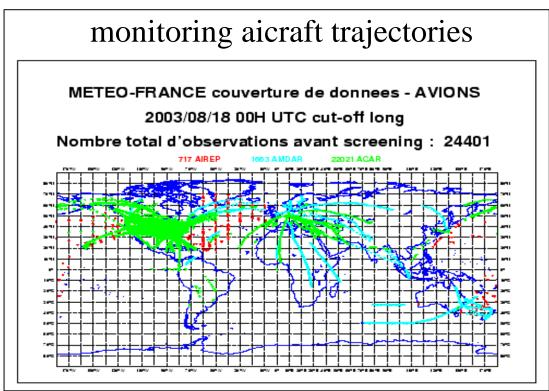
stability and variability of averages and variances (self-consistency is reassuring) location (compare with station catalogues and expected platform trajectories) duplicates (sometimes disguised under several IDs and encodings) consistency with climatological limits (if reliable) physical impossibilities (ship over land, station under the ground...) in non-real time : consistency with known weather and independent data sources (human reports, imagery, research instruments...) e.g. rain with no clouds...







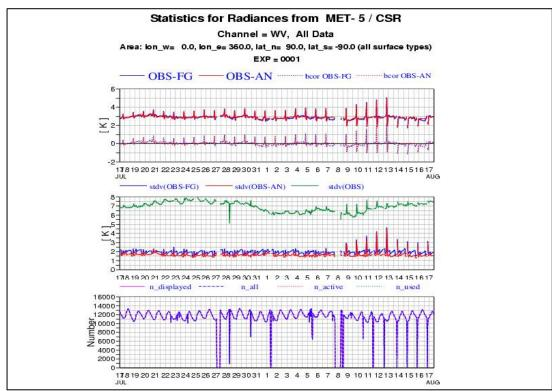


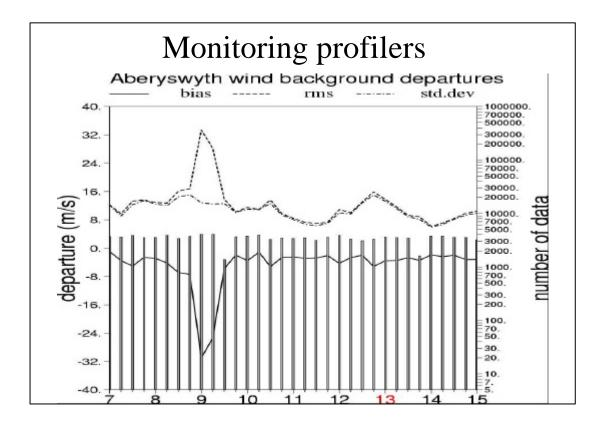


MONITORING : CONSISTENCY

- rarely reporting stations are scary (basic checks are difficult) and probably not useful (low weight in analysis)
- check compatibility of timeseries/spatial distributions with known possible variability in space and time
- compare with analyses if possible : the obs/analysis departures should be self-consistent (even if they are not perfect)
- e.g. satellite radiance bias and std.dev. monitoring vs models clearly shows biases and instrument failures (and model changes !)



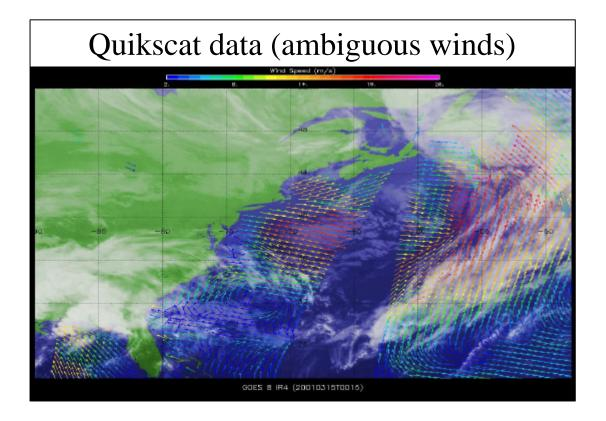






MONITORING : BUDDY CHECK

an observation consistent with its neighbours is probably right, but...
...several obs from the same sensor may contain correlated instrument errors !
consistency is not always true in nature (fronts, cloud boundaries)
often use for ambiguous data dealiasing (scatterometer or Doppler wind)





REAL-TIME QUALITY CONTROL : BASIC CHECKS

check right/dubious/wrong status from monitoring process

record QC decisions for debugging

background check : an obs must not be TOO inconsistent with the model background expected obs-bg departure = background + obs standard errors

several correlated obs may conspire to lead the model astray (e.g. creeping stratospheric biases)

obs preprocessing may already create spurious obs-model correlations

too strict bg check means obs/background error correlation = will prevent correction of wrong model features.

REAL-TIME QUALITY CONTROL : THINNING

thinning= reduction of the observation density in space and time

thinning discards some observed data

different from obs averaging (superobbing)

- pragmatic justification : avoid overwhelming assimilation CPU/memory/disk with excessive data amounts (e.g satellites, aircraft)
- correct justification : remove local obs error correlation (due to instrument, representativeness or interpolation error) by sampling at uncorrelated frequencies.

 thinning should avoid retaining wrong data, but remain random (do not take the obs closest to the model !)



REAL-TIME QUALITY CONTROL : VARIATIONAL QC
a clean mathematical for obs quality control based on Bayesian PDFs
allows gradual rejection of suspect observations
primarily rejects obs that disagree with the analysis = a kind of buddy check
used at ECMWF with small positive impact

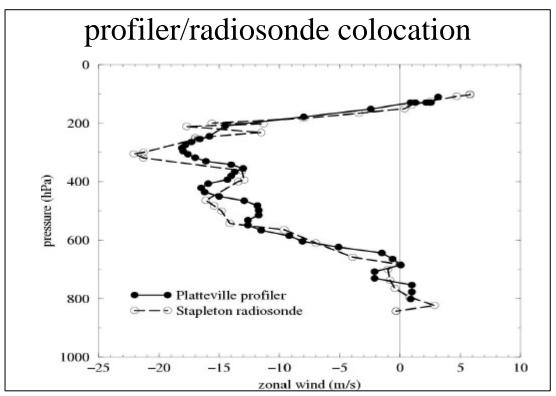
OBS ERROR STATISTICS ESTIMATION : COLOCATION

How do we measure obs errors if observations are in error?

- need for at least one reliable reference : instrument specifications, instrumented sites
- two colocated observations : $var(o_1 o_2) = var(o_1) + var(o_2)$ if their errors are uncorrelated
- an obs and a model : var(o-m) = var(o) + var(m) if the model error var(m) is precisely known (rare) and obs/model are uncorrelated i.e. the obs has not been assimilated into the model

BEWARE of biases or correlation that will corrupt the computation.





OBS ERROR STATISTICS ESTIMATION : COMMON SENSE

What to do about data from a brand new instrument?

get builder specifications of min expected noise levels $Ne\Delta T$

get specialists' opinion on observation operator errors (radiative transfer modelling, interpolation error, sensitivity to unknown input parameters)

plot space/time distributions and watch out for gross errors (location, unphysical variations)

compare with other similar instruments of known quality (they will not be perfect, either) compare with model fields if their quality is known

test their impact in data analysis and assimilation : do they improve the fit to other data ? do they improve model forecasts ?

some empirical tuning of rejection thresholds and error variances is always recommended.

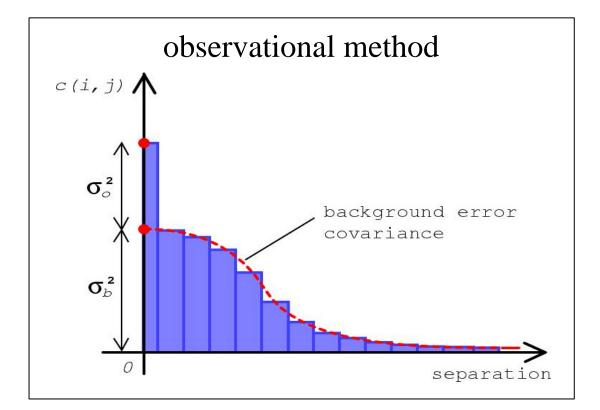


OBS ERROR STATISTICS ESTIMATION : OBSERVATIONAL METHOD

Applicable for large homogeneous sets of (obs,model) intercomparisons with similar error statistics.

- assuming no obs/model error correlation, homogeneous isotropic errors, mutually uncorrelated obs errors
- consider variogram : $cov(o_i m_i, o_j m_j) = f(d_{ij})$ where d_{ij} is a measure of distance between points i, j
- f(0) = var(o) + var(m) i.e. obs/model colocation
- $-f(0+\varepsilon) = var(m)$ because there is no spatial obs intercorrelation
- f(d) for d > 0 is the model error autocovariance as a function of distance.
- usually applied for model background fields with tens of thousands of values.
- sensitive to statistical inhomogeneities, biases, correlated obs errors.

Yields the model and observation error variances.





CONCLUSION

- 'observation errors' combine instrumental problems, effect of preprocessing, gross errors and unavoidable noise
- data with large errors must be deleted
- consistency with the model is not always a good thing
- data with smaller errors must be used with relevant weight in the analysis
- cross-validation data is rarely perfect, either.

It is necessary to consider all factors that might affect the good use of the observation.

Data with seemingly low quality may still be useful if it is abundant : a well-tuned data assimilation will filter out most of the errors.

REFERENCES

- Andersson, E. and H. Järvinen, 1999 : Variational quality control. Quart. Jour. Roy. Met. Soc., 125, 697–722.
- Hollingsworth, A., D. Shaw, P. Lönnberg, L. Illari, K. Arpe and A. Simmons, 1986 : Monitoring of observation and analysis quality by a data-assimilation system. *Mon. Wea. Rev.*, 114, 1225-1242.
- Ingleby, B. and A. Lorenc, 1993 : Bayesian quality control using multivariate non-normal distributions. Quart. J. Roy. Met. Soc., 1195-1225.
- Järvinen, H. and P. Undén, 1997 : observation screening and background quality control in the ECMWF 3D-Var data assimilation system. ECMWF Res. Dept. Tech. Memo. no.236, available from ECMWF, Shinfield Park, Reading RG2 9AX, UK.
- Onogi, K., 1998 : A data quality control method using forecasted horizontal gradient and tendency in a NWP system : dynamic QC. Jour. Met. Soc. Jap., 76, 497-516.